







Adelanto, California



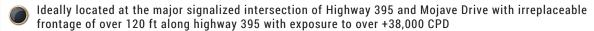
GAS STATION



Lewis Retail Centers

ADELANTO TOWNE CENTER





- Highway 395 is the main transportation route for commuters traveling north/south through Victorville.
 This thoroughfare grants access to significant employers located to the north of the property.
- Ideal location for QSR, drive thru and service oriented retail for minimal retail competition in an underserved market.
- The Adelanto Towne Center is supported by more than 140,000 residents (AHHI \$90,000) and 32,000 daytime employees in the 5-mile trade area.
- The Inland Empire is experiencing explosive growth, with an increase of approximately 50,000 to 60,000 new residents every year.
- The population of San Bernardino and Riverside Counties has now surpassed 4.5 million people, making it the 12th largest Metropolitan Statistical Area (MSA) in the United States and overtaking San Francisco.
- Adelanto has attracted several large-scale industrial projects, including a warehouse and distribution center for Walmart, and a manufacturing facility for a major aerospace company.







ROUTE 395



An estimated 1.3 million people visit Mammoth in the winter time spending an average of 4 days.



US Route 395 starts from Interstate 15 in Hesperia and connects to Mammoth Lakes in linear central California. Mammoth Lakes is one the premier outdoor vacation spots in California with over 2.8 million visitors per year. With only a small airport, 94% of visitors drive in and over half of those visitors coming from Southern California. Bakersfield





During the summer the amount of visitors rises to 1.5 million with the average stay increasing to 5 days.



Sequoia National Forest



39% of visitors are traveling as a family. The median household income of the visitors is \$90,000.

Preserve



San luis Obispo 💠

Santa Maria

lompoc

Santa Barbara

Right before Route 395 passes through Adelanto it travels along the Southern California Logistics Airport (SCLA). As a logistics airport it designed for businesses, military and freight use. Consequently this has lead to an increase in business development as several aerospace and national business are located nearby.

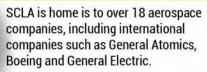
lancaster



Due to the increase in road traffic on the 395, Caltrans has spend \$60 million widening the road.



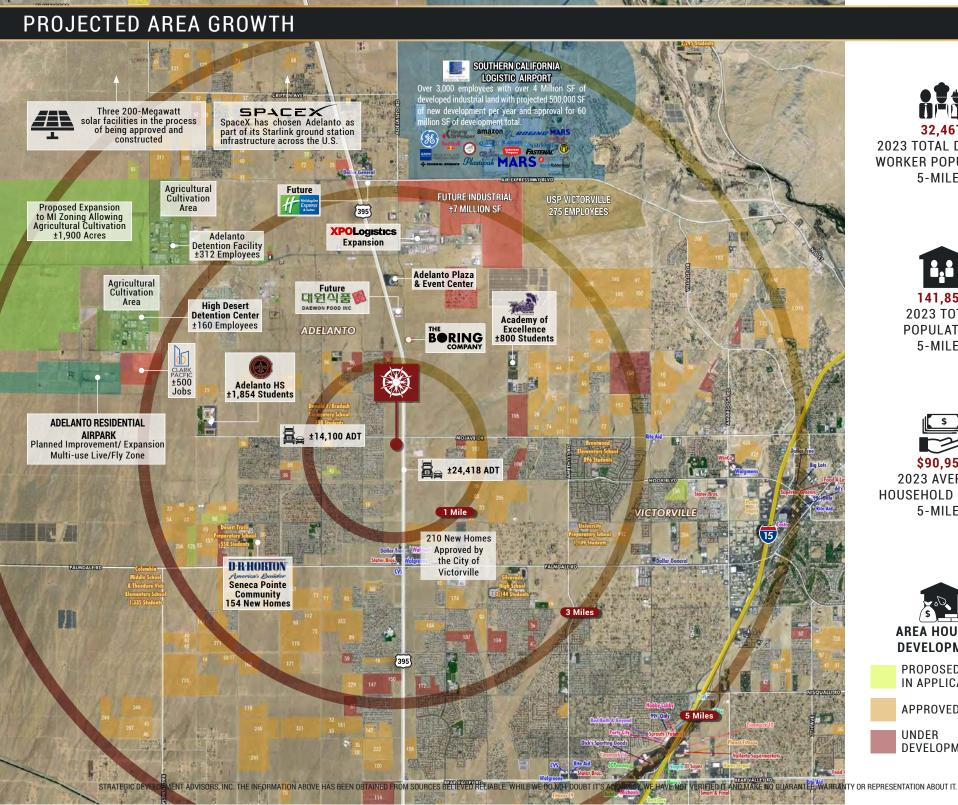
Los Angeles + Long Beach +



eanside

Because of it's location, Adelanto has attracted the attention of high profile companies. The Boring Company has facilities and soon SpaceX will build a ground station for it's satellites.





32,467 2023 TOTAL DAYTIME **WORKER POPULATION** 5-MILES









DEMOGRAPHIC PROFILE

		1-MILE	3-MILE	5-MILE
		RADIUS	RADIUS	RADIUS
	2028 TOTAL POPULATION	9,662	63,635	145,310
	2023 TOTAL POPULATION	9,141	61,670	141,852
	2023 TOTAL DAYTIME POPULATION	6,188	44,119	116,005
PULATION	2023 DAYTIME POPULATION: WORKERS	452	6,706	32,467
	2023 DAYTIME POPULATION: RESIDENTS	5,736	37,413	83,528
	2023 MEDIAN AGE	28.6	29.3	30.0
	2023 MEDIAN HOUSEHOLD INCOME	\$69,410	\$76,167	\$68,325
INCOME	2023 AVERAGE HOUSEHOLD INCOME	\$100,134	\$100,570	\$90,953
SEHOLDS	2028 TOTAL HOUSEHOLDS	2,415	15,479	37,462
	2023 TOTAL HOUSEHOLDS	2,275	14,949	36,434
	2023 AVERAGE HOUSEHOLD SIZE	4.01	4.02	3.72
DUSING	2023 HOUSING UNITS	2,336	15,479	37,462
	OWNER OCCUPIED	1,490	9,962	21,886
	RENTER OCCUPIED	785	4,987	14,548
	2023 AVERAGE HOME VALUE	\$299,362	\$453,925	\$400,260
	WHITE	23.05%	22.83%	26.38%
	BLACK/AFRICAN AMERICAN	17.22%	18.76%	18.02%
	ASIAN	2.54%	4.26%	3.84%
	AMERICAN INDIAN/ALASKA NATIVE	2.28%	2.05%	2.10%
AND HNICITY	PACIFIC ISLANDER	0.72%	0.71%	0.59%
	TWO OR MORE RACES	16.18%	16.31%	16.24%
	OTHER RACE	38.01%	35.09%	32.83%
	HISPANIC POPULATION	68.27%	61.87%	59.75%
	Source: ESRI, US Census			







Adelanto (Spanish for "Advance") is a city in San Bernardino County, California, United States. It is approximately 9 miles (14 km) northwest of Victorville in the Victor Valley area of the Mojave Desert, in the northern region of the Inland Empire.

Adelanto was founded in 1915 by E. H. Richardson, the inventor of what became the Hotpoint electric iron. He sold his patent and purchased land for \$75,000. He had planned to develop one of the first planned communities in Southern California.

The name Adelanto means 'progress' or 'advance' in Spanish, and was first given to the post office that was established on the site in 1917.Richardson never fully realized his dream, but his planning laid the foundation for the present day City of Adelanto.

As the wartime emergency developed early in 1941, the Victorville Army Air Field was established with land within the Adelanto sphere of influence. In September 1950, the air field was named George Air Force Base in honor of the late Brigadier General Harold H. George.

Adelanto continued as a "community services district" until 1970, when residents successfully lobbied for incorporation, and Adelanto became San Bernardino County's then smallest city. The city became a charter city in November 1992.











FOR LEASING INFORMATION

lelen Sarkisian T (626) 243 - 5290 ielen.sarkisian@sdacre.com DRE License : 01325914

Lewis Retail Centers



